

#### WEBINAR:

Oh Deer!
Driving Tips to
Prevent Collisions
with Wildlife







### Introducing today's partners



**Meg Bjordal** 

Program Coordinator

Wildlife Collision
Prevention Program





**Dustin Meierhofer** 

Director, Transportation and Northern Safety

**BC Forest Safety** 





#### Wildlife Collision Prevention Program

- Founded in 2001 in response to the increasing number and severity of wildlife vehicle collisions in BC
- Partnership between the BC Conservation Foundation and ICBC
- Safer highways for people and wildlife
- Public awareness, collaboration





#### **BC Forest Safety**




#### **Transportation Safety**

- Collaborates with industry to develop and implement actions to improve safety performance and reduce injuries and fatalities in **log hauling** sector.
- Works to improve resource road safety: driver training, road maintenance, radio communications, signage, etc.





## **Introducing today's presenters**



Angelina Robinson
Client Relationship
Manager



Rick Walters
Road Safety
Manager



#### **Overview**

- Why collisions with wildlife are a BIG road safety concern
- When and where collisions tend to occur
- What you can do: prep, planning, strategies and practices
- Questions, answers and discussion



#### Significant under-reporting = incomplete data

MoTI: 25% - 35%
 reported

• ICBC: <50% reported

Actual number could easily be **TWICE** what's reported





#### Collisions, consequences and costs

- 11,000+ each year one every hour, every day
- 880 injured victims; 3 or 4 fatalities
- Property damage claims costs: \$55 million+
- Preventable



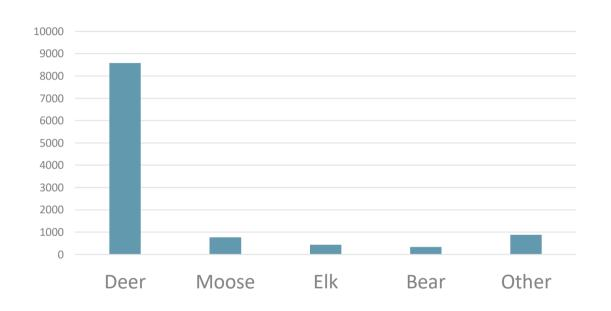


## Which, when and where collisions occur

## Preventing Collisions with Wildlife - Part One



#### Which species are involved?



Annual Average WVCs by Species in BC 2003 - 2007

Deer - 78%

Moose - 7%

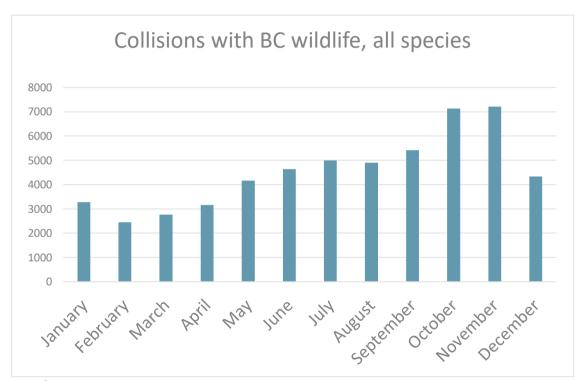
Elk – 4%

Bear - 3%

Other – 8%



#### Seasonal trend – all species



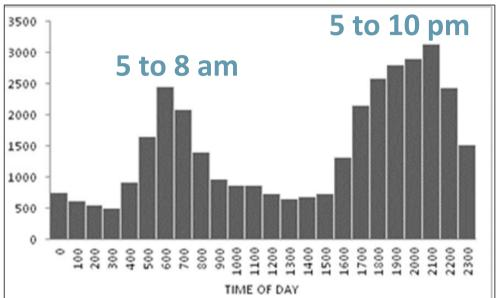
#### Beware:

- Fall: October,
   November
- Spring: May,
   June and July

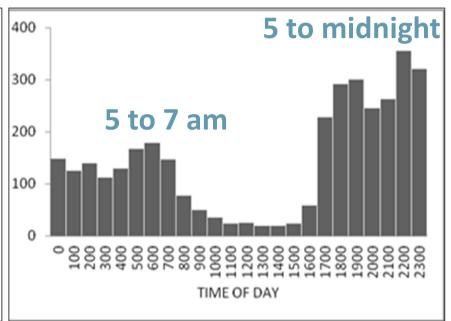


#### **Daily collision peaks**





#### Moose

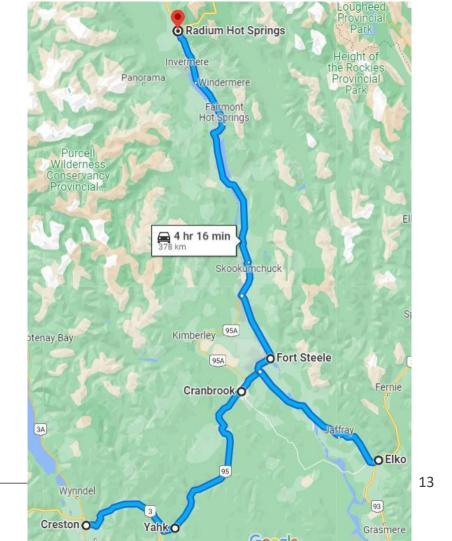




#### Kootenays

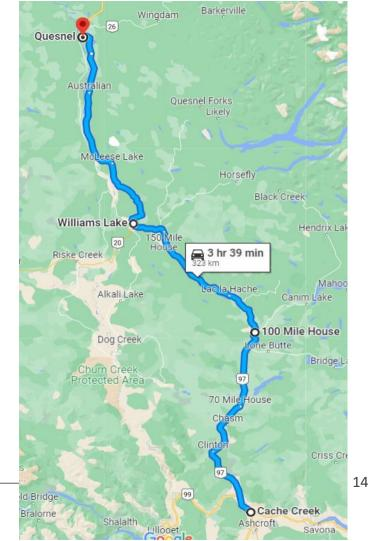
- 1. Fort Steele to Elko
- Fort Steele to Radium Hot Springs
- 3. Creston to Cranbrook





#### Cariboo

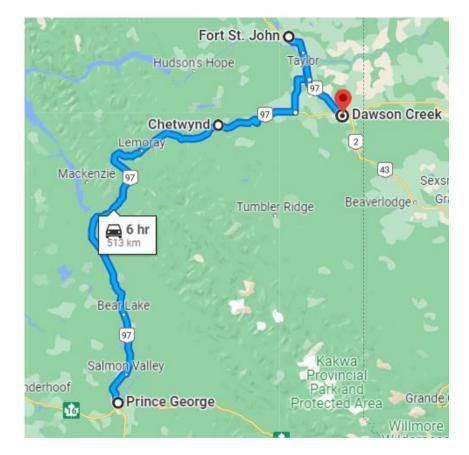
- 1. Williams Lake to Quesnel
- 2. 100 Mile House to Williams Lake
- 3. Cache Creek to 100 Mile House



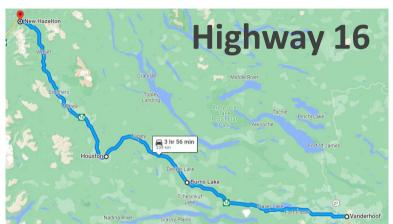


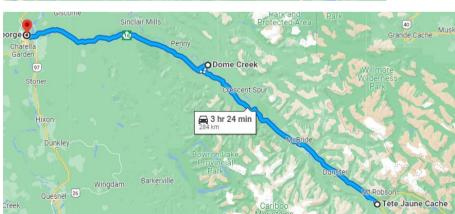
#### Peace - Omineca

- 1. Dawson Creek to Fort St John
- 2. Chetwynd to Dawson Creek
- 3. Prince George to Chetwynd

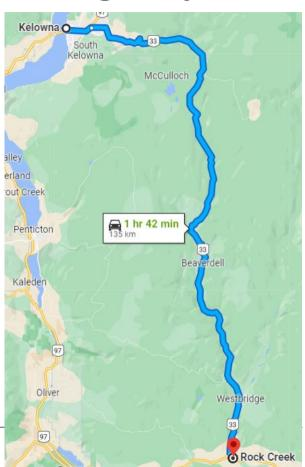








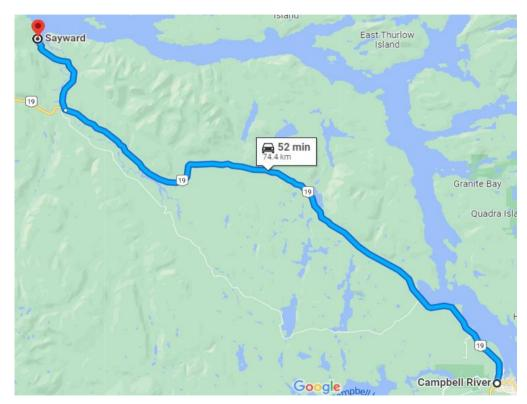
### Highway 33



#### Vancouver Island

Highway 19

1. Campbell River to Sayward





#### Where else?













#### Why are animals on the road, anyhow?

- Crossing to get to water, forage, habitat or mates
- Grass, shrubs greener sooner
- Road salt
- Mineral licks
- Easier travel than deep snow
- Escape predators





# Questions



## What can you do?




#### Prepare your vehicle

- 1. Thorough inspection esp. brakes, steering, tires
- 2. Correctly adjust seat and mirrors
- 3. Clean your windows inside and out
- 4. Lights
  - a. Confirm they ALL work
  - b. Headlights properly adjusted / aligned




#### Take advantage of technology – adaptive headlights





#### Forward collision warning systems



- Promising but evolving
- Limitations in harsh road, weather conditions
- Read your owner's manual



## **Rear-facing light bar**





#### Are YOU prepared?

- Competent, prepared driver is big part of success
- Get enough sleep
- Give yourself time to wake-up
- Break / snack to boost energy
- Don't forget your driving glasses





#### What's your plan?

- Think ahead: anticipate hazards, where and when
- Choose safest mode of travel

- 1977
- Use different route to avoid high-risk locations
- Adjust schedule to avoid peak periods
- Use local knowledge





#### Now you're underway

- Pay attention to signs, indicators of previous incidents
- Slow down; expand active scanning area
- Increase following distance
- Use centre lane
- Rehearse what if scenarios





#### Tips for spotting wildlife



- Watch for shiny eyes
- Black holes
- Interrupted light




Have passengers keep watch



### **Expect ... unpredictability**

- Range of possible responses
- Don't perceive threat no response
- Fight, flight or freeze
- Cross and re-cross the road
- Follow the leader





#### **Get ready – the longer view: 150 – 300 metres**

- Start slowing down
- Check mirrors
- Tap the brakes
- Hazard lights, flick hi-beams
- Prepare to come to a full stop





#### **Get ready – the closer view**

- Avoid emergency swerve unless larger than a deer
- Path of least resistance
- Evaluate options
- Steer behind animal








#### Oh deer! A crash is imminent

- Keep shedding speed
- Keep steering glancing blow better than head-on
- Warn passengers
- Prepare yourself
- Let up on brakes





#### Oh no! We've hit an animal.

- 1. Hazard lights warn others
- 2. Assess yourself, passengers
- 3. Safeguard the scene





#### Oh no! We've hit an animal.

- 4. Call 911
- 5. Conservation Officer: 1-877-952-7277
- 6. SPCA Provincial Call Centre: 1-855-622-7722



7. Move lifeless animal so not hazard to others



#### Oh no! We've hit an animal.

- 8. Take pictures of scene
- 9. Report to:
  - insurance company
  - employer, WSBC
  - maintenance contractor



10. Be ready with description / location info



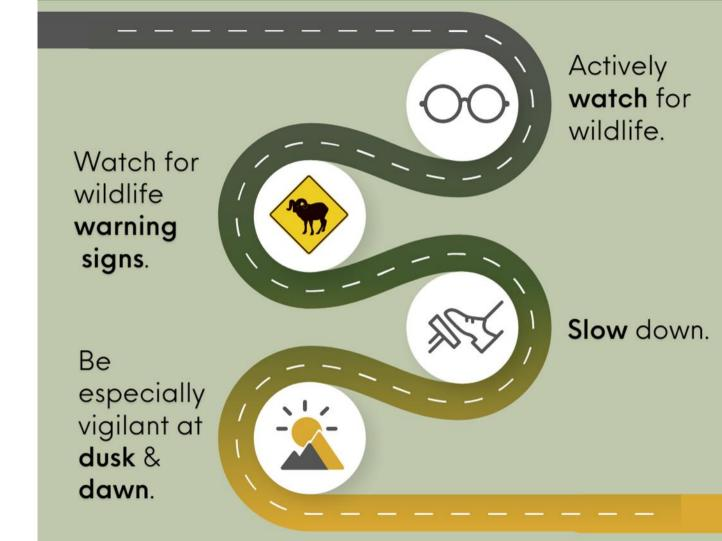
#### **Summary**

- Thousands of preventable collisions each year
- Know when and where risks are greatest
- Capable, prepared vehicle
- Driver rested and ready
- Trip plan that minimizes risks





#### **Summary**



# Questions



#### **Contact us**



**Angelina Robinson** 



arobinson@roadsafetyatwork.ca



**Rick Walters** 



rwalters@roadsafetyatwork.ca



**Dustin Meierhofer** 



dmeierhofer@bcforestsafe.org



Meg Bjordal



wcpp@bccf.com



#### Visit our websites for more tools and resources







bcforestsafe.org

wildlifecollisions.ca

roadsafetyatwork.ca



## Thank you

Please follow us:











#### Links to resources



#### **Wildlife Collision Prevention Program**

- Safety Tips
- <u>Frequently Asked Questions about Wildlife</u>
   Vehicle Collisions
- If a Collision Occurs



#### **Road Safety at Work**

- Avoiding Collisions with Wildlife tailgate meeting guide
- TripCheck-online trip planning tool



#### **BC Forest Safety**

- Resource Road Safety
- Resource Road Driver Training
- Log Hauling



#### Other helpful resources

- Wildlife Road Sharing Resource Centre
- ICBC Reported Crashes- Animal Impact-Crash Count
- ICBC Buying a Safer Vehicle Comparison Checklist
- <u>IIHS Vehicle Crashworthiness/Crash Avoidance</u> <u>Ratings</u>
- <u>DriveBC Report a Highway Problem</u>

